## Guíde to

# Moose Valley Trail



in Kachemak Bay State Park

Trail Access: North End - Mile 1.0 China Poot Lake Trail; South End - Mile 0.8 Poot

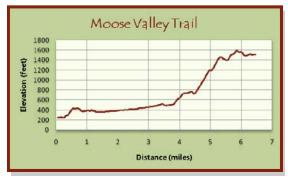
**Peak South** 

Allowable Uses: Hiking
Distance: 6.7 miles one way
Elevation Gain: 1,200 feet

Difficulty: Moderate to Difficult (long

grades)

Hiking Time: 3-4 Hours



#### Trail Description:

Beginning at China Poot Lake Trail junction (mile 1.0), this trail passes along the shore of Two Loon Lake, ascends through forested ridges and valleys, and then opens into Moose Valley's cottonwood meadows - alive with wildflowers and cow parsnip in mid-summer. Be attentive - tall grasses can obscure trail markers. Look for high waterfalls beyond the log footbridge over Moose Valley Creek and the gravel bar campsite (mile 1.6). Watch for goats on mountain ridges. Trail turns south, then switchbacks up the back of Poot Peak and passes the subalpine "Garden" lakes. (Trail here may be obscured by snow in early summer.) Trail ends at intersection with Poot Peak Trail.



#### Park Access:

Kachemak Bay State Park is accessed via boat from the Homer Harbor. Local water taxis can provide transportation to most park trailheads.

#### Camping:

Good camping on creek gravel bars above the ridge near mile 1.2, developed site at mile 1.6, subalpine meadows near Poot Peak.

#### Water Availability:

Two Loon Lake; Moose Valley Creek; small streams; Garden Lakes.

#### Special Features:

Trail traverses a variety of landscapes from Spruce/Cottonwood forest to open meadows and alpine lakes. Lightly travelled trail affords opportunities for solitude. Much wildlife; particularly Moose and Bear. Historic cabin along trail depicts areas history.

Park Rules: For a complete set of park rules visit:

http://dnr.alaska.gov/parks/units/kbay/kbay.htm

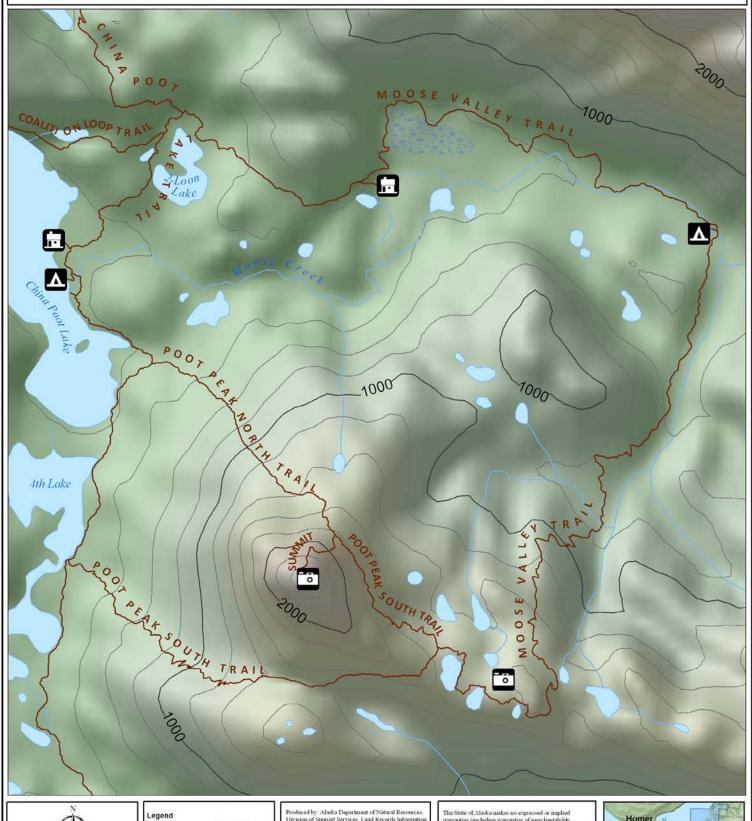


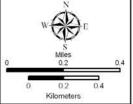




### Kachemak Bay State Park - Moose Valley Trail









Produced by: Alaska Department of Natural Resources, Division of Support Services, Land Records Information Section. Date Printed: December 12, 2009. Cartographers: Martin Stahl, Andre Kaeppele

This dataset includes GPS data collected during the summer of 2009 as port of the Alaska State Park. Trail Inventory Project. This map product has been reviewed by park pessum

Kachemak Bay State Park. (907) 235-7024 Alaska State Parks: www.dur.state.ak.us/parks. Emergency: 911. The State of Alaska makes no expressed or implied warnanties (including warnanties of merchantability and fitness) with respect to the character, function, or capabilities of this product or its appropriateness for any user's purposes. In no event will the State of Alaska be labele for any incidental, indirect, special, consequential or other damages auffreed by the user or any other person or entity whether from use of the product, any failure there of or otherwise, and in no event will the State of Alaska's liability to you or any one else exceed the product fee paid

